Mount Vernon Avenue North Complete Streets Project

Preferred Concept Design Alternatives | November 2023



Outline

Recommended Preferred Alternatives

Project Background

Original Concept Options

Community Feedback on Design Options

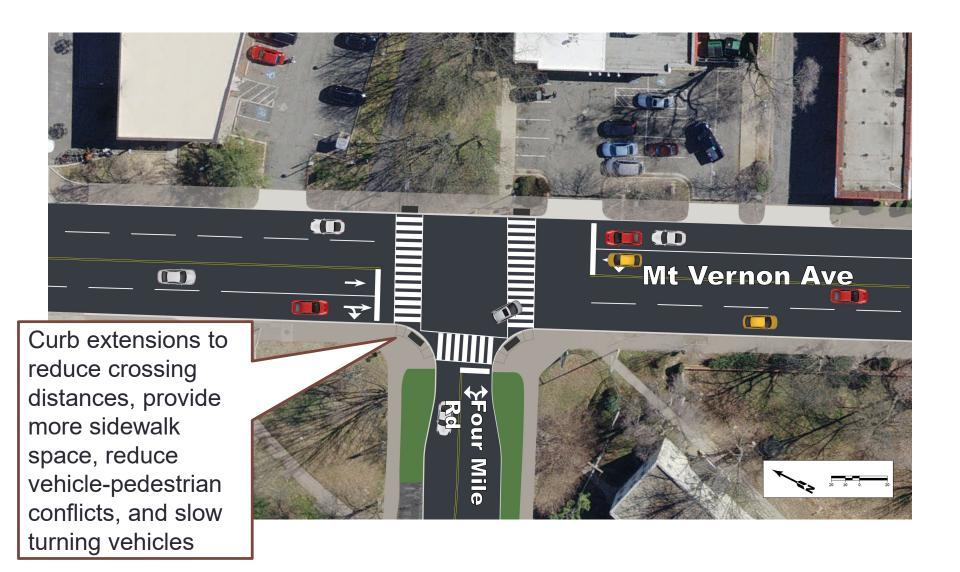
Next Steps

RECOMMENDED PREFERRED ALTERNATIVES

Preferred Alternatives

Intersection	Preferred Option	Recommended Modifications
Four Mile Road	Option 1	None
Executive Avenue	Option 1	Convert the existing southbound curbside lane into a right-turn only lane to accommodate a parking lane south of the intersection
Russell Road	Option 1	 Convert the existing on-street parking on the west side of Mount Vernon Avenue between Executive Avenue and Russell Road from overnight parking only to unrestricted parking. Add 2 permit-only parking spaces to Russell Road between Mount Vernon Avenue and Glebe Road. Add 7 parking spaces to Russell Road between Mount Vernon Avenue and Glebe Road, would be unrestricted from 6pm-7am daily, and for loading/unloading only at all other times.
Glebe Road	Option 2	 Shorten median to allow access to/from existing driveways Remove center roundabout crossing

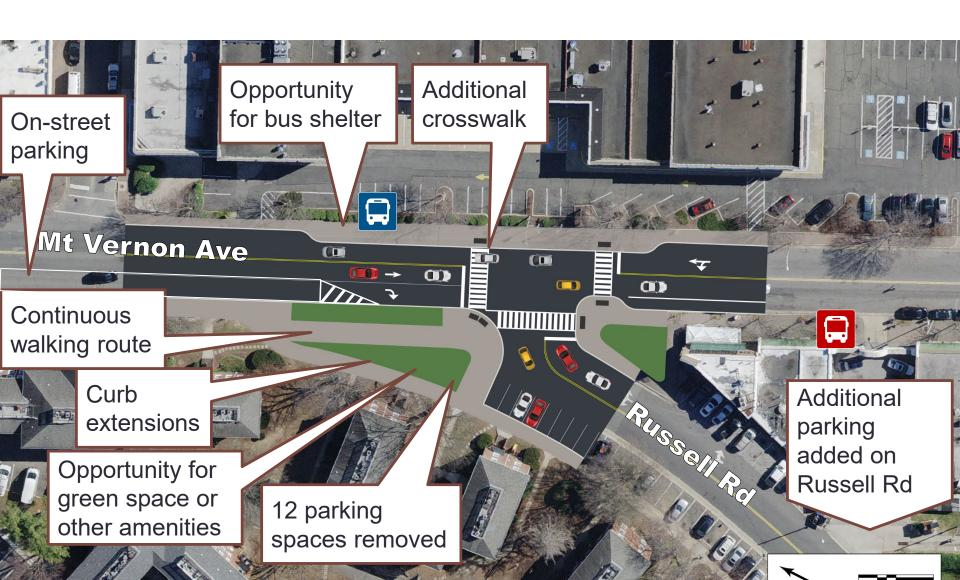
Four Mile Road – Preferred Alternative



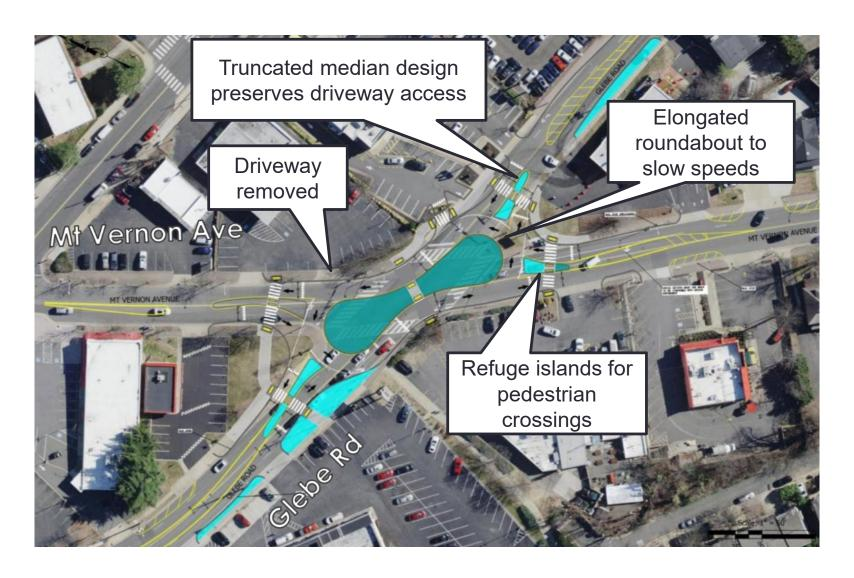
Executive Avenue – Preferred Alternative



Russell Road – Preferred Alternative



Glebe Road - Preferred Alternative



PROJECT BACKGROUND

Project Overview

Scope Background **Project Goals Funding**

- Signalized intersection improvements on Mt. Vernon Avenue between Glebe Road and Four Mile Road
- Arlandria-Chirilagua Plan (2021)
- Alexandria Mobility Plan (2021)
- Alexandria Transit Vision Plan (2019)
- Vision Zero Action Plan (2017)
- Transportation Master Plan: Pedestrian & Bicycle Chapter (2016)
- Improve pedestrian safety
- Reduce vehicle speeds
- Minimize conflicts between users
- Improve access to transit
- Preserve parking
- Grant funding from the Virginia Department of Transportation
- City funding

Existing Conditions

Intersections

➤ 4 signalized intersections

Crashes

3 fatal pedestrian crashes **

Transit

- ➤ Multiple bus routes; 8 bus stops
- ➤ Limited bus stop amenities

Cross-Section

→ 4 lanes between Four Mile Rd and Russell Rd; transitions to 2 lanes + parking



Past Community Comments



- ➤ Variety of modes
 - Walking
 - Bus
 - Bicycling
 - Driving
- Desire for:
 - Additional crosswalks
 - More and better bus shelters
 - Bicycle lanes
 - Reduced speeding and cut-through traffic
 - Preserving parking
 - More green space
 - Minimal traffic congestion

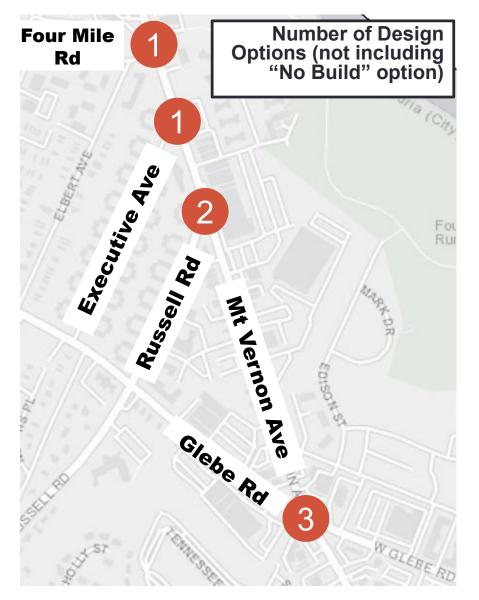
Past Community Comments



"Due to no bus shelters, people come to Casa Chirilagua when it rains to wait for the bus."

"The intersection of Mt
Vernon and Glebe is
ghastly! Very high
traffic, loud, no shade,
difficult and
dangerous to cross on
foot or bike, and a bit
of an eyesore."

Conceptual Design + Community Engagement



Community Outreach May-June 2022

- Project webpage
- Direct stakeholder communication
- Posters at bus stops
- eNews announcement
- Social media
- Online feedback form
- In-person public meeting
- All materials bilingual
- Traffic & Parking Board update, June 2022

Property Owner &
Stakeholder Engagement
July 2022-October 2023

- Regular meetings & feedback sessions
- Concept refinement

ORIGINAL CONCEPT OPTIONS & COMMUNITY FEEDBACK

Four Mile Road

Existing



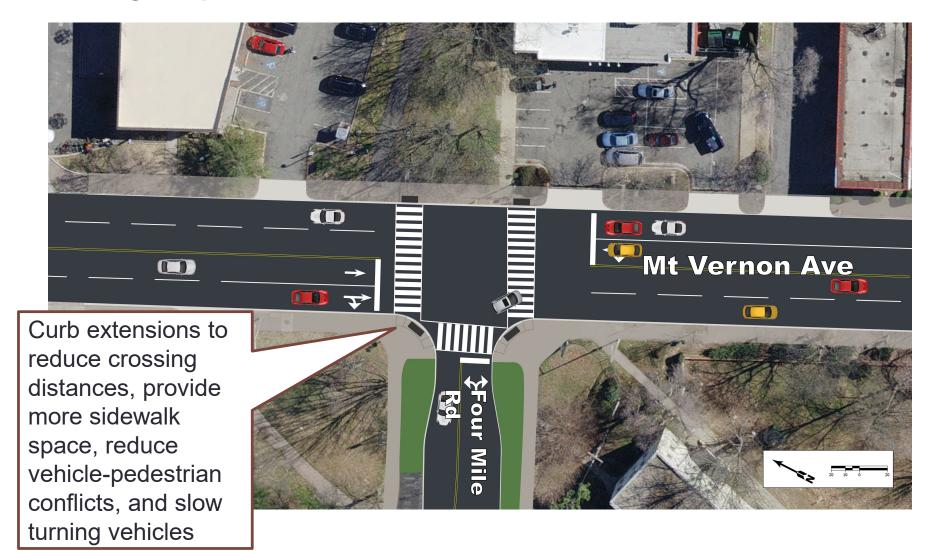
Access to Four Mile

Run Park Trail and

Casa Chirilagua

Four Mile Road – Preferred Option

Design Option 1 of 1



Four Mile Road

Design Option 1 of 1

3.4★
Average Rating








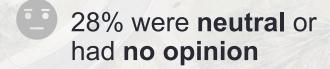












What people liked:

- Curb extensions reduce crossing distances (60%, 125 respondents)
- Tighter corners slow down turning vehicles (55%, 114)
- Signal timing adjustments reduce wait times for people crossing (51%, 106)

What people disliked:

No bicycle facilities

"Needs clarity for bikes crossing from Four Mile Run Trail."

- Alexandria resident, online survey

Executive Avenue

Existing



Long crossing

Fast turns onto

distances

Executive Avenue – Preferred Option

Design Option 1 of 1



Executive Avenue

Design Option 1 of 1

"This is a high priority."

- Alexandria resident, online survey



Based on 189 responses

- 70% liked this option
- 2 13% disliked this option
- 17% were **neutral** or had **no opinion**

What people liked:

- Curb extensions reduce crossing distances (69%)
- Tighter corners slow down turning vehicles
 (58%)
- Shelter for southbound bus stop (56%)
- Opportunity to add green space and pedestrian amenities (62%)
- Additional crosswalk provides easier access to bus stop (52%)

What people disliked:

- Tight corners are more challenging for drivers
- No bicycle facilities

Russell Road

Existing



 Fast turns onto Russell Rd

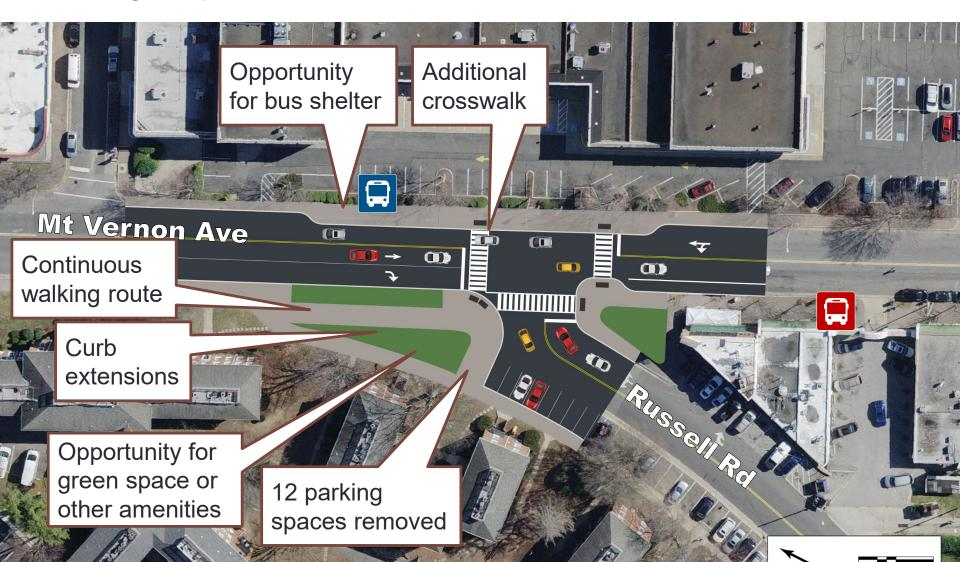
Limited crossing opportunities

Inconvenient pedestrian



Russell Road - Preferred Option

Design Option 1 of 2



Russell Road

Design Option 1 of 2

"Hate to lose so many parking spaces but the benefits here seem ample enough to justify it."

- Alexandria resident, online survey

3.6 Average Rating

Based on 188 responses

- 63% liked this option
- 29 19% disliked this option
- 18% were **neutral** or had **no opinion**

What people liked:

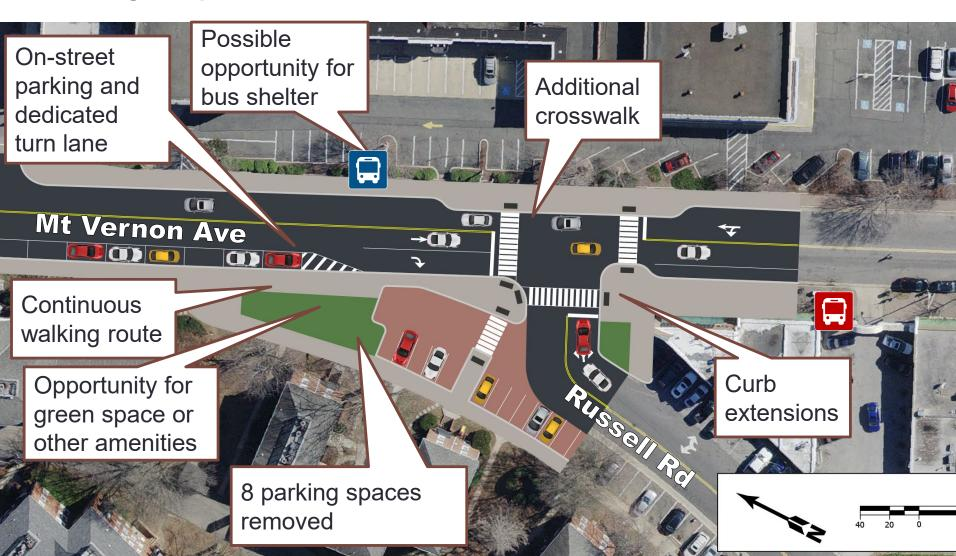
- Closed slip lane provides safe, continuous walking path across Russell Road (69%, 131 respondents)
- Adds a crosswalk (68%, 130)
- Reduces crossing distances (65%, 124)
- Curb extensions slow turning vehicles (51% 97)
- More sidewalk space and potential for landscaping or furnishing (58%, 111)

What people disliked:

- Concern about closed slip lane creating traffic backups
- Loss of parking

Russell Road – Not Preferred

Design Option 2 of 2



Russell Road Design Option 2 of 2

Confusing with parking two ways.

- Alexandria resident, online survey

3.0 Average Rating

Based on 168 responses

- 42% liked this option
- 236% disliked this option
- 22% were **neutral** or had **no opinion**

What people liked:

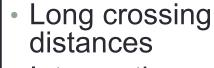
- Closed slip lane provides safe, continuous walking path across Russell Road (58%, 98 respondents)
- Adds a crosswalk (65%, 109)
- Reduces crossing distances (59%, 99)
- More sidewalk space and potential for landscaping or furnishing (52%, 88)

What people disliked:

- Concern that closed slip lane could cause traffic backups
- Parking spaces prevent opportunity for more green space

Glebe Road

Existing



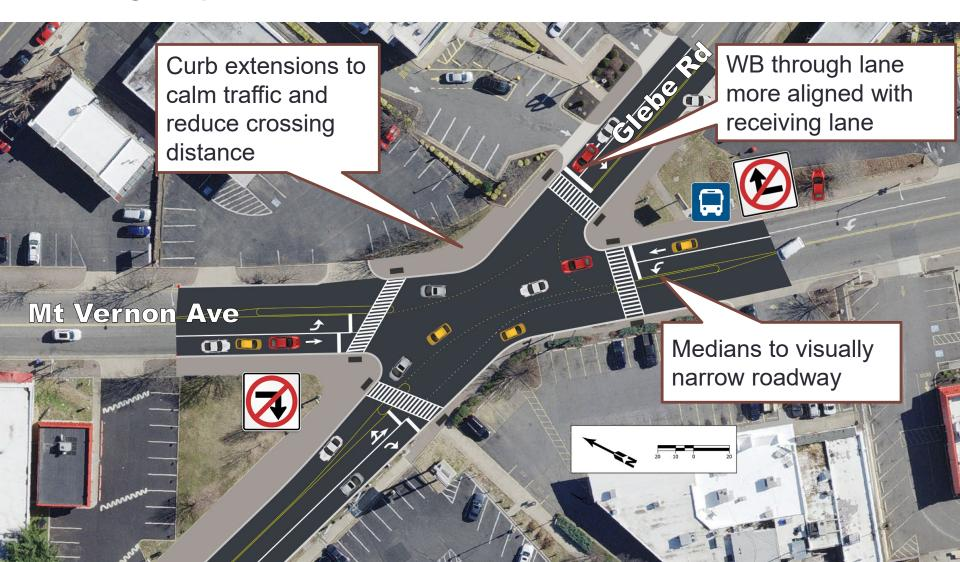
Intersection angle encourages fast turns

Multiple people killed



Glebe Road – Not Preferred

Design Option 1 of 3



Glebe Road

Design Option 1 of 3

2.9 **Average Rating**











Based on 186 responses



36% liked this option



33% disliked this option



31% were neutral or had no opinion

What people liked:

Reduces crossing distances and angles (65%)

What people disliked:

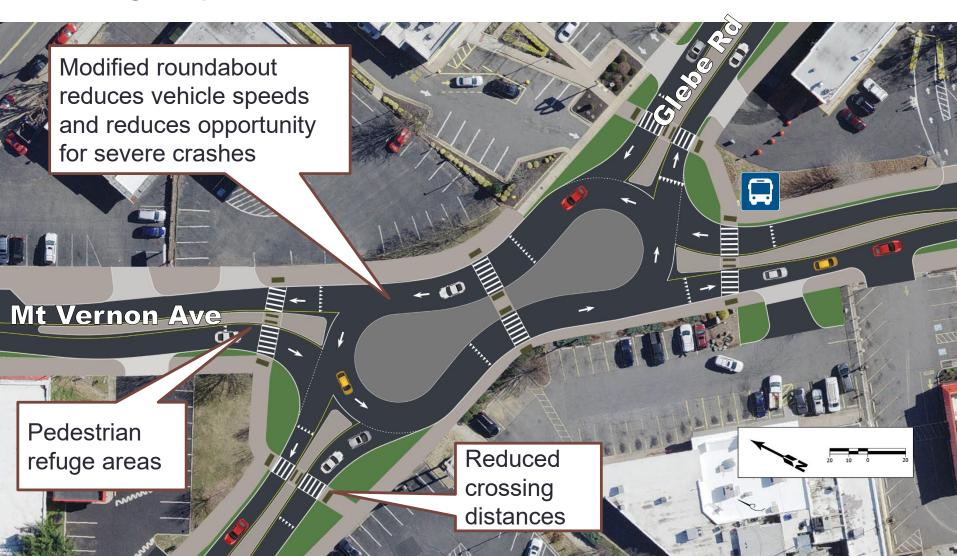
- No significant improvements
- Intersection still skewed

"Seems to prioritize vehicle throughput and makes only modest pedestrian improvements."

- Alexandria resident, online survey

Glebe Road – Preferred Option

Design Option 2 of 3



Glebe Road Design Option 2 of 3

"I actually like it, but to be blunt, I think people would freak out."

- Alexandria resident, online survey

3.4 Average Rating



- 56% **liked** this option
- 236% disliked this option
 - 8% were **neutral** or had **no opinion**

What people liked:

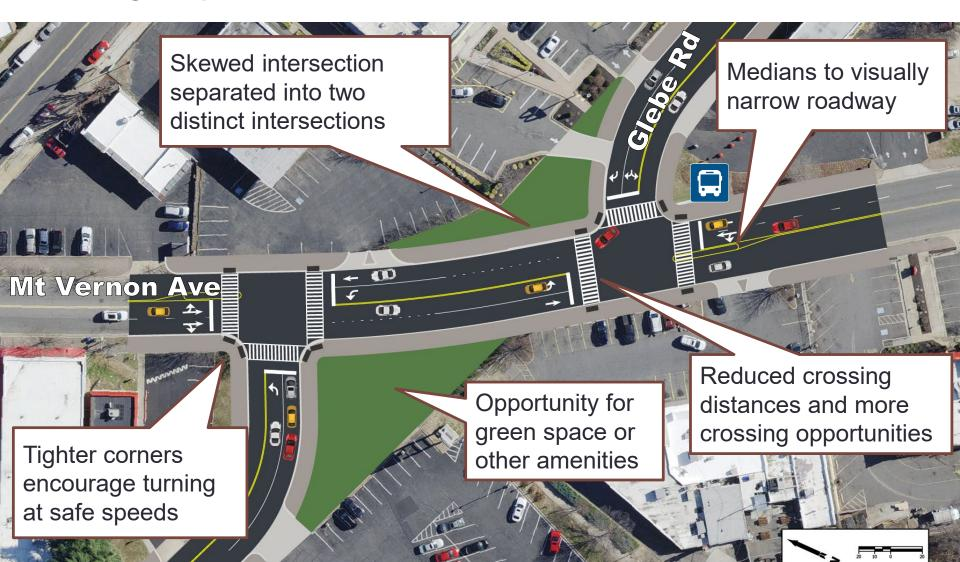
- Pedestrian refuge areas on all sides of intersection (63%)
- Ensures continuous traffic flow at safe speeds (60%)
- Reduces crossing distances (68%)
- Reduces number of crash points and likelihood of severe crashes (59%)
- Provides opportunity to create green space or a neighborhood gateway (59%)

What people disliked:

- Seems confusing for drivers
- No bicycle facilities

Glebe Road – Not Preferred

Design Option 3 of 3



Glebe Road

Design Option 3 of 3

"I like traffic being safer and not driving as fast but I don't like overall jamming up the traffic by making things less continuous."

- Alexandria resident, online survey

2.8 Average Rating















33% liked this option



43% disliked this option



24% were **neutral** or had **no opinion**

What people liked:

- Reduces crossing distances for pedestrians (63%)
- Tighter turns slow turning vehicles (55%)
- More pedestrian crossing opportunities (59%)
- Opportunity to add green space, benches, bike parking, or amenities to new pedestrian space (52%)

What people disliked:

- Concern that additional signal will create congestion
- Additional intersection creates additional conflict points
- Concern about bus travel time impacts

Resident Rating Summary

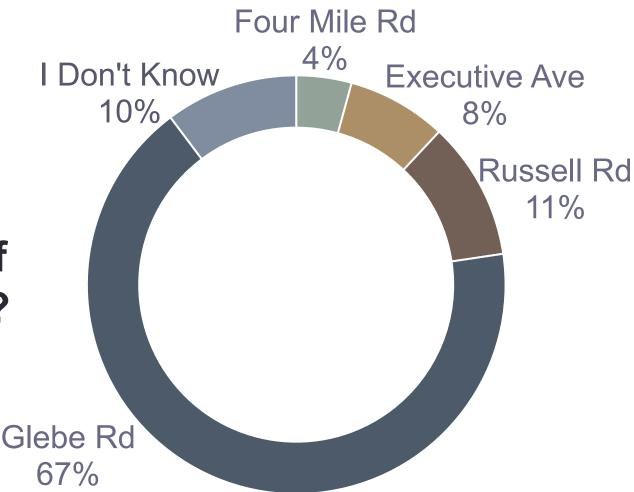
Location	Design Option	Rating (1-5)
Four Mile Road	Option 1*	3.4
Executive Avenue	Option 1*	3.8
Duggell Dood	Option 1*	3.6
Russell Road	Option 2	3.0
	Option 1	2.9
Glebe Road	Option 2*	3.4
	Option 3	2.8

^{*}Preferred Option

Additional Community Feedback



Based on 234 responses



Additional Community Feedback

How Important are the Following Goals?

Based on 235 responses

Improve Safety for People Walking

85% said Very Important or Extremely Important

Reduce Vehicle Speeds

55% said Very Important or Extremely Important

Minimize Risk of Crashes

75% said Very Important or Extremely Important

Make Bus Stops More Comfortable & Easier to Get To

47% said Very Important or Extremely Important

Preserve Parking

18% said Very Important or Extremely Important

NEXT STEPS

Next Steps

Traffic & Parking Board Public Hearing January 22, 2024

Initiate Detailed
Design

Continue Stakeholder Engagement Ongoing

